

Regional Data Tools for the Housing Element

PLANNING INNOVATIONS WEBINAR
OCTOBER 29, 2020

ABAG/MTC & HCD Presenters:

- -Matt Maloney, ABAG/MTC Planning Director
- -Sohab Mehmood, HCD TA Lead
- -Heather Peters, ABAG/MTC Principal Planner
- -Somaya Abdelgany, ABAG/MTC Associate Planner

Agenda

- I. Introduction
- II. HCD Presentation on Housing Needs and Site Inventory Requirements
- III. REAP-funded Regional Housing Technical Assistance Program
- IV. Housing Needs Data Packets Preview
 - Q&A
 - Breakout Room Discussion
- V. Housing Element Site Selection Tool Preview
 - Q&A
 - Breakout Room Activity
- VI. Closing





Housing Needs and Site Inventory Requirements



New Housing Elements Laws

SITES	CONSTRAINTS	HE COMPLIANCE	FAIR HOUSING	HOMELESSNESS	LAND USE	HOUSING NEEDS SECTION
AB 1397 (2017)	AB 879 (2017)	AB 101 (2019)	AB 686 (2018)	AB 2162 (2018)	SB 330 (2019)	AB 139 (2019)
SB 6 (2019)	AB 1483 (2019)	AB 72 (2017)		AB 101 (2019)	AB 671 (2019)	AB 686 (2018)
AB 1486 (2019)				AB 139 (2019)	AB 1763 (2019)	
AB 725 (2020)					No-net loss	
AB 686 (2018)						



AB 686 - Affirmatively Furthering Fair Housing

- Need to collect, include and analyze data around fair housing issues, fair housing enforcement, capacity of outreach, integration and segregation patterns, racially or ethnic concentrated areas of poverty, lack of access to opportunity and quality housing.
- Identify sites within the housing element that affirmatively further fair housing.
- Identify fair housing priorities and goals
- Identify metrics and milestones for determining progress towards fair housing results
- Develop strategies and actions to implement priorities and goals



Suggested Data Needs for AFFH

- Fair housing issues in the community
- Sites and their proximity to transit, jobs, schools, community facilities, etc.
- Racial and ethnic concentrated areas of poverty
- Segregation patterns
- To name a few...



Sites Inventory

LAW	GOAL	DATA NEEDS		
Limitations around reusing sites that have been used in past planning periods such as By-right housing provision when reusing sites - AB 1397, 2017	Are we identifying sites that developers/builders are interested in? Do you have enough incentives	Sites used in previous planning periods and vacant or non-vacant		
Increased scrutiny for using sites that are too small (1/2 acre) or too large (10 acres) - AB 1397, 2017	Are we identifying sites that have a realistic potential to develop for affordable housing? For example, can sites smaller than ½ acre accommodate affordable housing?	Parcel size, uses, history of completing affordable projects on small or large sites		
Sites need to be identified throughout the community in a manner that affirmatively furthers fair housing - AB 686, 2017	Are you identifying sites in both areas of opportunity as well as concentrated areas of poverty and pairing it with policies such as place based strategies and antidisplacement policies?	Location of sites in relation to neighborhoods, amenities and resources such as jobs, schools, services, transit, etc.		



How HCD can help

- Technical Assistance Plans for the ABAG region
 Don't forget to fill out the ABAG HCD TA Survey!
- **→**Planning Grants
- > Pre-approved data and other services in partnership with ABAG
- ➤ Building Blocks: A Comprehensive Housing Element Guide
- ➤ Single Points of Contact when developing your housing elements

 ➤ Including pre-submittal consultant and review



REAP-funded Regional Housing Technical Assistance



REAP Delivery Model

Regional Assistance

Peer Cohorts

Work Groups





Community Engagement

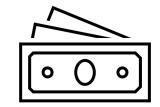






Local Allocations

Planning Collaboratives





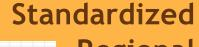
Regional Consulting Bench



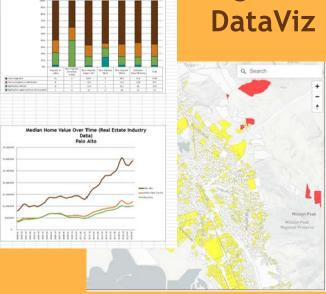
REGIONAL "VALUE ADD"

Produce common products like staff presentations of new laws once vs. 109 times





Regional







Cost Savings on consulting & contract admin



FREE UP LOCAL \$ FOR LOCAL PRIORITIES!

Housing Needs Data Packets



Housing Needs Data Packets

- Local Need: Housing Element law requires Housing Needs Section that quantifies and analyzes jurisdiction's housing needs and resources available to address them
- Project Objective: data packets to assist local jurisdictions with identifying and illustrating their housing needs in a way that:
 - Meets minimum state requirements
 - Informs meaningful and equitable policies and programs



Project Deliverables

Fall 2020: Jurisdiction-level Data Packets

- Excel tables and figures with text explanations that can be placed in the Housing Needs Section
 - Minimum data required from HCD Building Blocks
 - Some data related to AFFH
 - Pre-reviewed by HCD for consistency with state requirements

Early 2021: County-level Narratives + AFFH Data Packets

- Narrative templates for Housing Needs Section that tell a story about key trends and model indepth analysis around topics of local interest
- Additional data to meet AFFH requirements, pending guidance from HCD



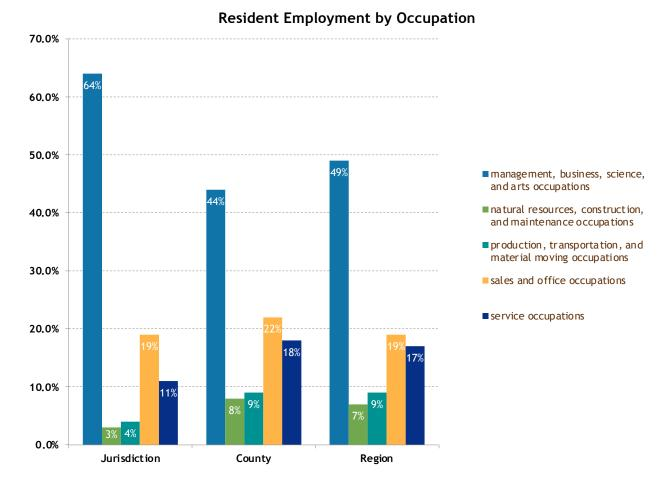
Data Categories Addressed

- Population, Employment, and Household Characteristics
- People Experiencing Homelessness
- People with Disabilities, Including Developmental Disabilities
- Large Families and Female-Headed Households
- Seniors
- Farmworkers
- Housing Stock Characteristics
- Overpayment and Overcrowding
- Extremely Low-Income Housing Needs
- Assisted Housing Developments at Risk of Conversion
- Projected Housing Needs Regional Housing Needs Allocation*
- Affirmatively Furthering Fair Housing*



*Pending availability

Population, Employment, and Household Characteristics

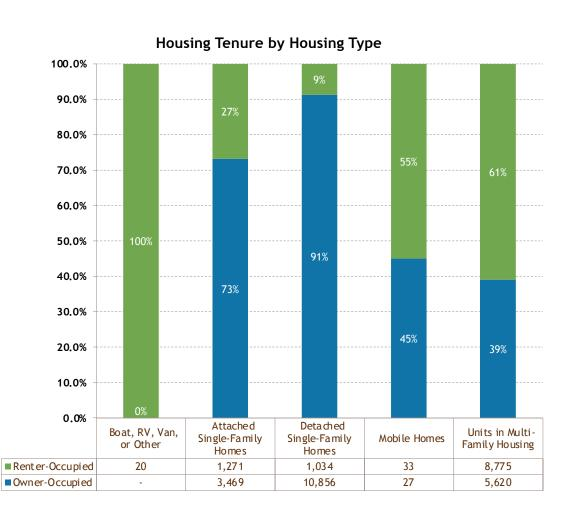




Data Source: U.S. Census Bureau, American Community Survey 5-Year Data 2014-2018, C24010

Population, Employment, and Household Characteristics

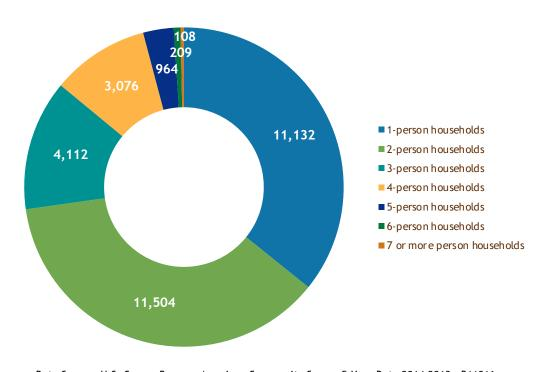




Data Source: U.S. Census Bureau, American Community Survey 5-Year Data 2014-2018, B25032

Large Families and Female-Headed Households

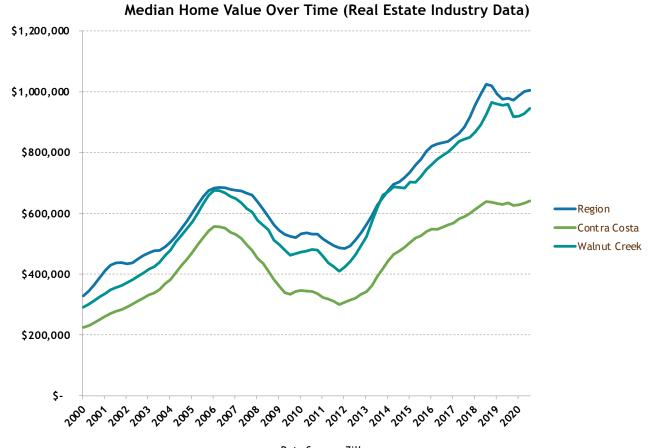
Households by Household Size

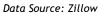


Data Source: U.S. Census Bureau, American Community Survey 5-Year Data 2014-2018, B11016



Housing Stock Characteristics

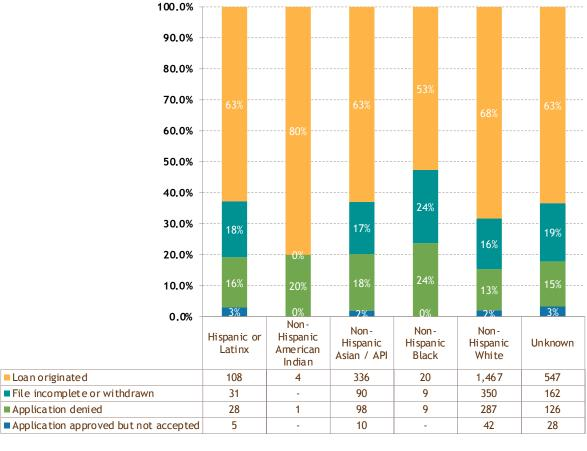






Affirmatively Furthering Fair Housing

Mortgage Applications and Acceptance by Race





Data Source: Federal Financial Institutions Examination Council's (FFIEC) Home Mortgage Disclosure Act loan/application register (LAR) files



Breakout Session #1 Discussion

- 1) Are there any suggestions for the jurisdiction-level housing needs data packets that were previewed?
- 2) What are the key housing need trends, including those related to AFFH, in your county?
- 3) What stories do you think need to be told about housing needs in your county?



Housing Element Site Selection Tool



Housing Element Site Selection Tool

- Local Need: Housing Element law requires Site Inventory of land suitable and available for new housing to accommodate RHNA by income level
- Project Objective: web-based mapping tool to guide local jurisdictions in identifying potential sites that
 - Align with new state requirements
 - Support regional and local priorities



Project Deliverables

Fall 2020: BETA Testing Tool

- Screen sites based on HCD's minimum requirements
 - View key parcel characteristics
 - Identify parcels requiring rezoning or additional analysis
 - Update local parcel data
 - Auto-populate sections of HCD's new "Site Inventory Form"
 - Provide feedback

Early 2021: Interactive Online Tool

- Incorporate feedback and facilitate deeper analysis
 - Realistic capacity calculations
 - Affirmatively Furthering Fair Housing
 - Rezoning implications
 - Financial Feasibility
 - GHG/VMT reduction
 - Resilience



Screening Criteria

ADEQUATE SITES: can be used to accommodate RHNA at any income category, including low and very low income

POTENTIAL SITES: could potentially accommodate RHNA, but will require rezoning or further analysis to determine whether it is adequate and for which income category

HIGHLY CONSTRAINED SITES: will likely require significant mitigation and investment to accommodate RHNA at any income category

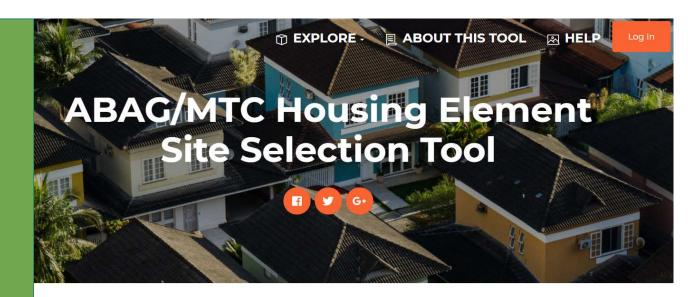


HCD Site Inventory Form

*) A				E	G	1	1	×	M	N	P
1 Table A: Housing Ele	site Addressintersection		Assessor Parces	Consolidated S -	Zoning Designation	Max Density Allowed	Parcel Size (Gros	Existing Use/Vacancy v	Publicly-Owned w	Identified in Last/Last Two Planning	Lower Income Capacity
Enter jurisdiction name in 'Start Here' tab. The jurisdiction name will auto	Enter the number and name of street, if available. Enter an intersection, if, and only if, a site address is not available. This information is necessary to locate.	Enter the ZIP code. This information is necessary to		From the drop down list, select the same letter for parcels that will be consolidated into		Enter the maximum density allowed on each parcel expressed as units per acre. This is the density allowed after	Enter the size of the	If the parcel is vacant, enter "Vacant". If the parcel is nonvacant, then include a description of the existing use(s). If the existing use includes residential units, enter the number of existing residential units, enter the existing use (e.g.,	From the drop-down list, select whether the parcer is publicly owned, and, if so, the type of entity that owns		Enter estimate of the net number of lower income units that can be accommodated on each parcel dater any recore orogram al completed. The extramate must include adjustments to reflect land use controls and alte improvement requirements but may rely on established minimum directly standards.
5											
7											
8											8
10											
12								V.			
13											
15											
17											
19											,
20											
22											
23 24											
25 26				is s							
27			\:	H.							
28											0
30											
32											
34											
35											
37			L.								
39											
41											
42							a contract of				
44							el .				



<u>Application</u> Demonstration



About This Tool

. The Housing Element Site Selection (HESS) Tool is a web-based mapping tool developed by ABAG and MTC to guide Bay Area local jurisdictions in identifying potential sites for new housing that align with state Housing Element requirements and support regional and local priorities, including equity, growth, and climate goals.







Breakout Session #2 Activity

- 1) What would you like to be able to do with this tool?
- 2) What functions should we prioritize as we refine the tool?
- 3) What parcel data points would be helpful to include?
- 4) Do you have thoughts on the screening criteria?



Next Steps

➤ Fall 2020:

- Frequently Asked Questions: email us at HousingTA@bayareametro.gov
- > Jurisdiction-level Data Packets: submission to HCD next week and release to jurisdictions upon completion of HCD review
- >BETA Testing Tool: email with account access instructions next week
- ➤ Next Planning Innovations on December 10th: Housing Elements and SB743, what's the connection?

≻Early 2021:

- **County-level Narratives + AFFH Data Packets** → County-level Narratives + AFFH Data Packets
- **≻Online Tool**
- ➤ Initiate County Collaboratives



